
2024/2025



A Level

Geography Course Booklet

"KNOWLEDGE THROUGH THE LIGHT OF FAITH"



Course Booklet Contents

- Page 2: Examination Guidance.
- Page 3: Assessment Objectives & Command Words.
 - Pages 4-5: Examination Breakdown/Requirements.
 - Page 6: NEA Fieldwork
 Information.
 - Pages 7-8: Learning Journeys.
 - Pages 9-10: Resources.
- Page 10-13: Reading, Listening & Watching Topic Links/Guidance.
- Pages 14-34: Spec Course Content.

A Level: Geography Overview

2 Year A Level Course

Exam Board: Edexcel (Pearson)



Paper One: Dynamic Landscapes, Physical Systems & Sustainability (9GEO/01)

30% Of A Level

Examination: 2 hours 15 minutes.

Marks: 105.

2024 Grade Boundaries: A: 73/105 (70%). A: 65/105 (62%). B: 56/105 (53%). C: 47/105 (45%).

Modules/Topics

- Topic One: Tectonic Processes & Hazards (/16)
- Topic Two B: Coastal Landscapes & Change (/40)
- Topic Five: The Water Cycle & Water Insecurity & Topic Six: The Carbon Cycle & Energy Security (/49).

Paper Two: Dynamic Places, Human Systems & Geopolitics (9GEO/02)

30% Of A Level

Examination: 2 hours 15 minutes.

Marks: 105.

2024 Grade Boundaries: A: 77/105 (73%). A: 69/105 (66%). B: 59/105 (56%). C: 49/105 (47%).

Modules/Topics

- Topic Three: Globalisation & Topic Seven: Superpowers (/32)
 - Topic Four A: Regenerating Places (/35)
 - Topic Eight A: Health, Human Rights & Intervention (/38).

<u>Paper Three</u>: Synoptic Investigation Of A Geographical Issue (9GEO/03)

20% Of A Level

Examination: 2 hours 15 minutes.

Marks: 70.

2024 Grade Boundaries: A: 57/70 (81%). A: 51/70 (73%). B: 45/70 (64%). C: 39/70 (56%).

Content Overview (Rooted Across Papers 1/2)

- Players.
- Attitudes & Actions.
- Futures & Uncertainties.

Non-Examined Assessment: Independent Investigation (9GEO/04)

20% Of A Level

Examination: N/A.

Marks: 70.

2024 Grade Boundaries: A: 60/70 (86%). A: 55/70 (79%). B: 48/70 (69%). C: 41/70 (59%).

Content Overview

- Internally Assessed & Externally Moderated.
 - 3000-4000 Word Written Report.
 - Individual Investigation.

^{*} Grade Boundaries Subject To Change Post-Examinations: Dependent On National Performance.

Assessment Objectives: A Level Geography – Pearson Edexcel (9GEO)

<u>AO1</u>: *Demonstrate* knowledge and understanding of places, environments, concepts, processes, interactions and change upon a variety of scales (34% Of A Level).

<u>AO2</u>: Apply knowledge and understanding in different contexts to interpret, analyse and evaluate geographical information and issues (40% Of A Level).

AO3: Use a variety of relevant **quantitative**, **qualitative** and **fieldwork** skills to investigate geographical questions and issues, interpret, analysis and evaluate data/evidence and construct arguments to draw conclusions (**26% Of A Level**).

Breakdown of Assessment Objectives

	Asse	ssment Object	ives	Total for all
Paper	A01 %	AO2 %	A03 %	Assessment Objectives
Paper 1	13	15.75	1.25	30
Paper 2	13	15.75	1.25	30
Paper 3	5.5	6	8.5	20
Non-examination assessment: Independent Investigation	2.5	2.5	15	20
Total for GCE A Level	34%	40%	26%	100%

Command word	Definition
Analyse	Use geographical skills to investigate an issue by systematically breaking it down into individual components and making logical, evidence-based connections on the causes and effects or interrelationships between the components.
Assess	Use evidence to determine the relative significance of something. Give balanced consideration to all factors and identify which are the most important.
Calculate	Produce a numerical answer, showing relevant working.
Complete	Create a graphical representation of geographical information by adding detail to a resource that has been provided
Draw/Plot	Create a graphical representation of geographical information.
Evaluate	Measure the value or success of something and ultimately provide a balanced and substantiated judgement/conclusion. Review information and then bring it together to form a conclusion, drawing on evidence such as strengths, weaknesses, alternatives and relevant data.
Explain	Provide a reasoned explanation of how or why something occurs. An explanation requires understanding to be demonstrated through the justification or exemplification of points that have been identified.
Suggest	For an unfamiliar scenario, provide a reasoned explanation of how or why something may occur. A suggested explanation requires a justification/exemplification of a point that has been identified.

Paper 1 (Paper code: 9GEO/01)

Written examination: 2 hours and 15 minutes

30% of the qualification

105 marks

Content overview¹

- Area of study 1, Topic 1: Tectonic Processes and Hazards
- Area of study 1, Topic 2: Landscape Systems, Processes and Change including optional sub-topics from which students choose one from two: 2A: Glaciated Landscapes and Change or 2B: Coastal Landscapes and Change
- Area of study 3, Topic 5: The Water Cycle and Water Insecurity
- Area of study 3, Topic 6: The Carbon Cycle and Energy Security

Assessment overview

An externally-assessed written examination comprising three sections.

Section A relates to Topic 1: Tectonic Processes and Hazards.

Section B relates to *Topic 2: Landscape Systems, Processes and Change*. Students answer questions on **either** *Topic 2A: Glaciated Landscapes and Change* **or** *Topic 2B: Coastal Landscapes and Change*.

Section C relates to *Topic 5: The Water Cycle and Water Insecurity* and *Topic 6: The Carbon Cycle and Energy Security*.

The examination may include short open, open response and resource-linked questions. The examination includes 12-mark and 20-mark extended writing questions. Calculators may be used.

Paper 2 (Paper code: 9GE0/02)

Written examination: 2 hours and 15 minutes

30% of the qualification

105 marks

Content overview¹

- Area of study 2, Topic 3: Globalisation
- Area of study 2, Topic 4: Shaping Places including optional sub-topics from which students choose one from two: 4A Regenerating Places or 4B Diverse Places
- Area of study 4, Topic 7: Superpowers
- Area of study 4, Topic 8: Global Development and Connections including optional sub-topics from which students choose one from two: 8A Health, Human Rights and Intervention or 8B Migration, Identity and Sovereignty

Assessment overview

An externally-assessed written examination comprising three sections.

Section A relates to *Topics 3 and 7: Globalisation/Superpowers*.

Section B relates to *Topic 4: Shaping Places*. Students answer questions on **either** *Topic 4A:* Regenerating Places **or** *Topic 4B: Diverse Places*.

Section C relates to *Topic 8: Global Development and Connections*. Students answer questions on **either** *Topic 8A: Health, Human Rights and Intervention* **or** *Topic 8B: Migration, Identity and Sovereignty.*

The examination may include short open, open response and resource-linked questions. The examination includes 12-mark and 20-mark extended writing questions. Calculators may be used.

Paper 3 (*Paper code: 9GE0/03)

Written examination: 2 hours and 15 minutes

20% of the qualification

70 marks

Content overview

The specification contains three synoptic themes within the compulsory¹ content areas:

- Players
- · Attitudes and actions
- Futures and uncertainties.

The synoptic investigation will be based on a geographical issue within a place-based context that links to the three synoptic themes and is rooted in two or more of the compulsory content areas.

Assessment overview

An externally-assessed written examination. A resource booklet will contain information about the geographical issue.

All questions in the examination draw synoptically on knowledge and understanding from compulsory content drawn from different parts of the course.

The examination may include short open, open response and resource-linked questions. The examination includes 8-mark, 18-mark and 24-mark extended writing questions. Calculators may be used.

Non-examination assessment: Independent Investigation (9GEO/04)

Non-examined assessment

20% of the qualification

70 marks

Content overview

- The student defines a question or issue for investigation, relating to the compulsory or optional content. The topic may relate to any aspect of geography contained within the specification
- The student's investigation will incorporate fieldwork data (collected individually or as part of a group) and own research and/or secondary data
- The fieldwork, which forms the focus and context of the individual investigation, may be either human, physical or integrated physical-human
- The investigation report will evidence independent analysis and evaluation of data, presentation of data findings and extended writing
- Students will be expected to show evidence that they have used both quantitative and qualitative data to support their independent investigation as appropriate to the particular environment and/or location.

Assessment overview

- The investigation report is internally assessed and externally moderated.
- The student will produce a written report of 3000-4000 words.

Non-examination assessment: Independent Investigation (Paper code: 9GE0/04)

- The student undertakes an independent investigation, producing a written report of 3000-4000 words.
- · The student defines a question or issue relating to the compulsory or optional content.
- The student's investigation will incorporate fieldwork data (collected individually or as part
 of a group) and own research and/or secondary data.
- The report will evidence independent analysis and evaluation of data, presentation of data findings and extended writing.
- The report is internally assessed and externally moderated.
- The independent investigation report must be submitted at the end of the course.
- Centres must ensure that independent investigation reports submitted are valid for the series in which they are submitted.

Content assessed

The fieldwork which forms the focus and context of the individual investigation may be either human, physical or integrated physical-human. The topic must relate to an aspect of geography in the specification, and facilitate the development of the following core skills:

- research relevant literature sources and understand and write up the theoretical or comparative context for a research question
- · define the research questions which underpin field investigations
- demonstrate practical knowledge and understanding of field methodologies appropriate to the investigation of core human and physical processes
- observe and record phenomena in the field and devise, implement and justify practical approaches taken in the field, including frequency/timing of observation, sampling, and data collection approaches so that good quality data/ information can be collected
- demonstrate knowledge and understanding of the techniques appropriate for analysing field data and information and for representing results, and show ability to select suitable quantitative or qualitative approaches and to apply them
- demonstrate the ability to interrogate and critically examine field data in order to comment on its accuracy and/or the extent to which it is representative, and use the experience to extend geographical understanding
- show the ability to write up field results clearly and logically, using a range of presentation methods and apply existing knowledge, theory and concepts in order to understand field observations and make a well argued case
- evaluate and reflect on fieldwork investigations, explain how the results relate to the wider context and show an understanding of the ethical dimensions of field research.

Edexcel Pearson - Important Links/Website

1) A Level Edexcel Specification:

https://qualifications.pearson.com/content/dam/pdf/A%20Level/Geography/201 6/specification-and-sample-assessments/pearson-edexcel-gce-a-levelgeography-specification-issue-5-final.pdf

2) A Level Edexcel Geography Past Papers:

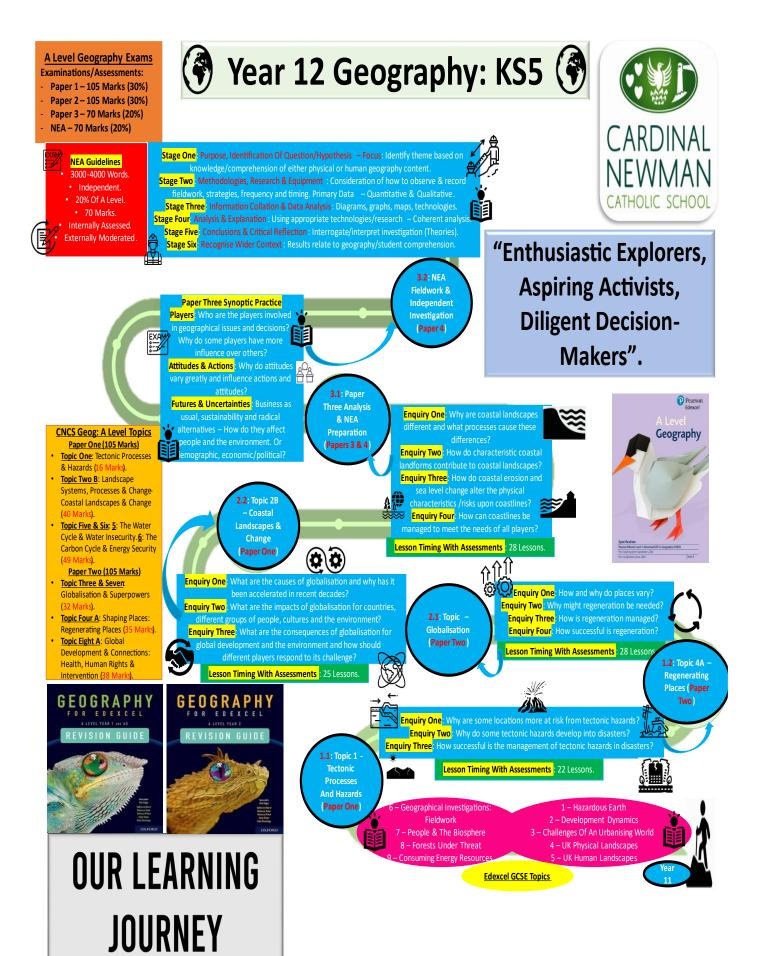
https://qualifications.pearson.com/en/qualifications/edexcel-a-levels/geography-2016.coursematerials.html#%2FfilterQuery=Pearson-UK:Category%2FExam-materials

3) A Level Edexcel Geography – Fieldwork Planner & Guide:

https://qualifications.pearson.com/content/dam/pdf/A%20Level/Geography/2016/teaching-and-learning-materials/Fieldwork-Planner-and-Guide.pdf

4) A Level Edexcel Geography - Guide To Maths For Geographers:


https://qualifications.pearson.com/content/dam/pdf/A%20Level/Geography/201 6/teaching-and-learning-materials/Maths_for_geographers_guide.pdf





🔊 Year 13 Geography: KS5 🔇





A Level Geography Exams Examinations/Assessments

- Paper 1 105 Marks (30%) (Topics 1, 2B, 5 & 6) (2 Hours 15 Minutes)
- Paper 2 105 Marks (30%) (Topics 3, 4A, 7 & 8A) (2 Hours 15 Minutes)
- Paper 3 70 Marks (20%) (Synoptic Links Physical/Human) (2 Hours 15 Minutes)

NEA - 70 Marks (20%) (Completed In Year 12)

3.2: Exam Paper Three Synoptic Practice Players: Who are the players invo 1/2/3

"Enthusiastic Explorers, Aspiring Activists, **Diligent Decision-**Makers".

Why do some players have more Attitudes & Actions: Why do attitude

ary greatly and influence actions and \mathbb{A}^{Δ}

Futures & Uncertainties: Business as l, sustainability and radical alternatives - How do they affect people and the environment. Or

hree Synoptic Practice & Preparation apers 1/2/3

Enquiry One: What are the processes operating within the hydrological cycle from global to local scale?

Enquiry Two: What factors influence the rological system over short- and long term timescales?

Enquiry Three: How does water insecurity occur and why is it becoming such a global issue for the 21st century?

Lesson Timing With Assessments: 20 Lessons





Pearson

CNCS Geog: A Level Topics Paper One (105 Marks)

- Topic One: Tectonic Proces
- Topic Two B: Landscape Systems, Processes & Change Coastal Landscapes & Change
- Topic Five & Six: 5: The Water Cycle & Water Insecurity, 6: The Carbon Cycle & Energy Security

Paper Two (105 Marks)

- Topic Three & Seven: Globalisation & Superpowers
- Topic Four A: Shaping Places: Regenerating Places (35)
- Topic Eight A: Global Development & Connections: Health, Human Rights &



The Water Cycle &

from place to place? Enquiry Two: Why do human rights vary from place to place?

Enquiry Three: How are human rights used as arguments for

Enquiry Four: What are the outcomes of geographical ntions for human development and human rights?

1.1: Topic 7 -

Paper Two


Lesson Timing With Assessments: 28 Lessons.


Enquiry One: How does the carbon cycle operate to maintai Enquiry Two: What are the consequences for people and the .1: Topic 8/

ent of our increasing demand for energy? Enquiry Three: How are the carbon and water cycles linked to global climate systems?

Lesson Timing With Assessments: 20 Lessons

1.2: Topic 6 Carbon Cycle & Energy Security Paper One





OUR LEARNING JOURNEY

Enquiry One: What are superpowers and how have they changed overtime Enquiry Two: What are the impacts of superpowers on the global economy,

Enquiry Three: What spheres of influence are contested by superp

Lesson Timing With Assessments: 18 Lessons.

eographical Investigation People & The Biosphere 8 - Forests Under Threat

Consuming Energy Resou

- Health

Rights &

Intervention

Paper Two

2 - Development Dynamics 3 - Challenges Of An Urbanising World 4 - UK Physical Landscapes 5 - UK Human Landscape


1 – Hazardous Earth


Edexcel GCSE Topics



THE BASICS!

In Geography, like any A Level subject, there is lots to learn! It is essential that you complete the required reading and class work to ensure you are able to succeed. We will give you copies of textbooks and material in lessons and these are the minimum requirement. We use a range of textbooks for each unit as they are all better in different ways.





We will also supplement the textbooks in lessons with extra articles and resources – ensure your folder is organised and you know how these resources link to what you are studying.

Recommended Textbooks/Revision Guides For Exam Preparation

- Geography for Edexcel A Level Year 1 and AS Student Book
- Geography for Edexcel A Level Year 2 Student Book
- Pearson Edexcel A Level Geography Book 1 Fourth Edition Paperback
- Pearson Edexcel A Level Geography Book 2 Fourth Edition Paperback
- Pearson Edexcel A-level Geography Student Guide 1: Physical Geography
- Pearson Edexcel A-level Geography Student Guide 2: Human Geography Paperback
- Pearson Edexcel A-level Geography Workbook 2: Human Geography
- Pearson Edexcel A-level Geography Workbook 1: Physical Geography

Tips For A Level Geography Success

- 1) Go Beyond Class/Textbook: Reading around topics is so important. Use resources available and recommendations from the teacher. There are not fixed case studies, there are thousands to choose from!
- 2) Know Your Specification: Review the specification carefully, identifying topics for exam, exam-style questions etc.
- 3) Exam Practice: Refer to the link above to access past papers to begin practicing real exams from 2017-24.
- **START REVISION EARLY:** Those achieving A*/A start revision early, assembling folders, reading around their topics, getting to grips with new terminology and case studies. Independency is key for success at A Level!
- 5) NO PLAGARISM: In your NEA, you can be removed from you're a Level course (same rules as university).
- 6) Analytical Question Approach: From GCSE, wording of Geography questions can be challenging. Break it down, think about what the question is asking and plan out your response whilst maintaining focus. COMMAND WORDS (Page 3)!
- 7) Geographical Answers: USE AS MANY EXAMPLES AS POSSIBLE IN EQUAL DEPTH/ANALYSE! Compare/contrast focus
- 8) Quality Not Quantity: It is not about how much you write, it's what you write. Focus on the question, manage time.

Extra Links - Case Studies & Wider Reading

- https://www.pearsonschoolsandfecolleges.co.uk/a-level-geography-place-context-examples
- https://studyrocket.co.uk/revision/a-level-geography-edexcel
- https://geographyrevisionalevel.weebly.com/

READING



There are lots of excellent books to help you explore more! Sometimes even just reading specific chapters will enrich your under understanding of an issue or a case study. Even fiction books can give you a better understanding of places, perspectives and issues.

TOPIC	BOOKS TO READ
Globalisation	The Almighty Dollar - Dharshini David Globalization: A Very Short Introduction - Manfred B. Steger Invisible Hands: Voices from the Global Economy - McSweeney's.
Regenerating Places	Poverty Safari: Understanding the Anger of Britain's Underclass – Darren McGarvey How to Kill a City: Gentrification, Inequality, and the Fight for the Neighborhood - Peter Moskowitz
Superpowers	 New Silk Roads - Peter Frankopan Hegemony or Survival – Noam Chomsky The Looting Machine – Tom Burgis The Human Tide: How Population Shaped the Modern World - Paul Morland Hegemony or Survival - Noam Chomsky
Health, Human Rights and Intervention	Invisible Women: Exposing Data Bias in a World Designed for Men - Caroline Criado-Perez Dead Aid: Why Aid Is Not Working and How There Is a Better Way for Africa - Dambisa Moyo
Coastal landscapes and change	 Coast: The Journey Continues - Christopher Somerville The Beach Book: Science of the Shore - Carl Hobbs Coastal Flooding impacts and adaptation measures for Bangladesh -Saquib Ahmad Khan and Ali Hossain
Tectonic hazards	 Disaster by Choice – Ilan Kelman The Big Truck That Went By: How the World Came to Save Haiti and Left Behind a Disaster - Jonathan M. Katz Volcano - James Hamilton
The carbon cycle and energy security	A Bigger Picture: My Fight to Bring a New African Voice to the Climate Crisis Vanessa Nakate Adventures in the Anthropocene: A Journey to the Heart of the Planet We Made – Gaia Vince
The water cycle and water insecurity	 ⁺ When the River Runs Dry – Fred Pearce ⁺ The Boy Who Harnessed the Wind - William Kamkwamba

READING



It's not just books that you can read to explore more! There are lots of excellent article to read too. Stay up to date with the news using the websites listed on the first page, and others, to go beyond this list!

TOPIC	ARTICLES TO READ
Globalisation	 Will Covid-19 have a lasting impact on globalisation? - Harvard Business Review The Container That Changed the World - New York Times This Is Not Your Goldmine. This Is Our Mess - Fast fashion and the circular economy
Regenerating Places	 Fall in Redruth food bank donations 'frightening' – BBC The Syncopated Geography of Hip-Hop – ESRI Story Map Battersea 'doesn't feel like home anymore' say residents calling for more social housing – London News Surf, scones but no homes: the battle for the soul of Cornwall – The Guardian HS2: Joy and frustration as £3bn rail link is scrapped – BBC
Superpowers	How India will consume in 2030: 10 mega trends – WEF What is China's Belt and Road Initiative? – The Guardian The Ukraine war shows the limits of US power - Vox
Health, Human Rights and Intervention	 What is the ECHR and how did it intervene in UK's Rwanda flight plans? – Guardian Newspaper Human Rights Watch – Not a single article, but loads here on the website to explore!
Coastal landscapes and change	 Sea level rise in England 'will put 200,000 homes at risk by 2050' – The Guardian Tales from the edge: The Norfolk village disappearing into the sea – The Independent The country disappearing under rising tides – BBC Images reveal how coastal erosion could dramatically change Greece landscape – The Independent Coastal erosion threatens Senegal's rock climbing clique – The Independent
Tectonic hazards	Forget dogs: These rats could be the future of search and rescue – Science Haiti: a long descent to hell – The Guardian Japan's earthquake preparation has spared it from a far worse fate – The Guardian Cientists provide explanation for exceptional Tonga tsunami – Science Daily Guatemala's Fuego volcano: How the tragedy unfolded - BBC
The carbon cycle and energy security	 Carbon Colonialism – Decolonising Geography Antarctica and Climate Change – Arc GIS Story Map Twenty-first century energy wars: how oil and gas are fuelling global conflicts – Energy Post
The water cycle and water insecurity	 'Consequences will be dire': Chile's water crisis is reaching breaking point – The Guardian Dozens dead, millions stranded as floods ravage Bangladesh and India – The Guardian California's drought has caused entire towns to sink nearly a foot in just one year – San Francisco Chronicle





Podcasts are such an easy way to explore more! You can even listen to them on your way to school and learn on the go... Some of these re whole series, others are single episodes.

TOPIC	THINGS TO LISTEN TO
Globalisation	50 Things That Made the Modern Economy - Shipping Containers What makes Delhi's air so deadly? – Vox – YouTube
Regenerating Places	Thinking Allowed – Skill - Laurie Taylor explores the social construction of the notion of skilled work. The Reason Why Podcast Series – Seamas Carey takes a deep dive look at the social issues, housing crisis, hidden history and culture wars of contemporary Cornwall. What is rural gentrification? Professor Martin Philips - RGS Ask The Geographer Podcast
Superpowers	A conversation with Tim Marshall (author of Prisoners of Geography) Pod Saved the World Series – Crooked Media The Inquiry Series – BBC World Service - The Inquiry gets beyond the headlines to explore the trends, forces and ideas shaping the world. Doomsday Watch Series – Arthur Snell - Doomsday Watch explores the geopolitical threats of tomorrow
Health, Human Rights and Intervention	Declarations - the podcast brings in academics, activists, and practitioners for discussions about their areas of expertise as they relate to human rights. Rightscast - Bringing together diverse voices from all over the world, a human rights lens is used to better understand current events, to discuss key issues, and to explore how to achieve social change.
Coastal landscapes and change	Dr Anjana Khatwa and the UNESCO World Heritage Jurassic Coast - RGS Ask The Geographer Podcast Losing Louisiana – BBC Documentary Podcast What Causes Coastal Erosion? - Naked Scientists Podcast
Tectonic hazards	The dark geocultural heritage of La Soufrière with Jazmin Scarlett – RGS Ask The Geographer Podcast Disasterology with Samantha Montano - What is a disaster vs. a catastrophe? Who makes it their life's work to go help? Volcanology with Jess Phoenix - Learn how hot magma is, how volcanoes are formed and what thrills Jess about volcanoes
The carbon cycle and energy security	The Climate Question Series – BBC World Service - Stories on why we find it so hard to save our own planet, and how we might change that. Costing the Earth Series – BBC - Fresh ideas from the sharpest minds working toward a cleaner, greener planet. Lots of carbon, but links to other units too. Soil moisture and feedback cycles; southern Africa as a carbon sink – University of Oxford Geography Department
The water cycle and water insecurity	What's Up With Water? Series - Circle of Blue provides relevant, reliable, and actionable on-the-ground information about the world's resource crises. How desalination could solve the growing water crisis – The Unseen Podcast Solving Water Scarcity: Bermuda – BBC Documentary Podcast

WATCHING |



It's important you engage in more reading, but watching can also enrich your knowledge and understanding too! Documentaries, short videos and even films can help to broaden your understanding of aeographical issues.

	geographical issues.
TOPIC	THINGS TO WATCH
Globalisation	 Michael Palin in North Korea – Channel 5 Mediterranean with Simon Reeve - Ep4 − Fortress Europe - BBC Air Pollution in Delhi – YouTube Bombay Calling – Daily Motion
Regenerating Places	
Superpowers	
Health, Human Rights and Intervention	
Coastal landscapes and change	
Tectonic hazards	The Impossible – Netflix – Film based on true events of the 2004 Boxing Day tsunami. Linside The Aftermath Of China's Disastrous Earthquake – YouTube MegaQuake: Hour That Shook Japan – YouTube Haiti: An Island Adrift - ARTE – YouTube Expedition Volcano – BBC – Daily Motion
The carbon cycle and energy security	 Before the Flood – National Geographic – YouTube Explained: The End of Oil – Vox – YouTube Why the US and Iran are fighting over this tiny waterway – Vox – YouTube Climate Change Vox Playlist - YouTube
The water cycle and water insecurity	 More than a River - The Murray-Darling system and its people - YouTube Explained: World's Water Crisis - Netflix - YouTube Blue Gold: Water Wars - YouTube

WATCHING



Documentaries are great, but to stretch you a bit further and prepare you for university, these excellent recorded lectures from a range of universities are another fab way to explore more! Many of these links also include further resources too.

	also include further resources too.
TOPIC	THINGS TO WATCH
Globalisation	Alir-Travel Mobilities – Professor Peter Adey – Royal Holloway University Exploring Oceans – Goods, flows, people - Dr Rachael Squire - Royal Holloway University University Gentrification and the Global City – Dr Oli Mould - Royal Holloway University People on the Move - Professor Katie Willis - Royal Holloway University Biocultural landscapes - Professor Jay Mistry - Royal Holloway University
Regenerating Places	
Superpowers	Arctic geopolitics – Professor Klaus Dodds – Royal Holloway University Global systems and governance - Dr Bethan Davies and Prof. Klaus Dodds - Royal Holloway University Superpower Geopolitics - Dr Alasdair Pinkerton – Royal Holloway University
Health, Human Rights and Intervention	Global systems and Governance: Human Rights and Climate Change − Professor Katherine Brickell - Royal Holloway University
Coastal landscapes and change	Managing the coastline in the context of natural processes and human activity - Dr Peter French - Royal Holloway University
Tectonic hazards	Yolcanic hazards - Professor Simon Blockley - Royal Holloway University
The carbon cycle and energy security	Carbon Cycle — Wildfires - Dr Daniele Colombaroli — Royal Holloway University Global atmospheric & ocean circulation systems — Dr Celia Martin-Puertas - Royal Holloway University
The water cycle and water insecurity	

Paper One Specification - Topics 1, 2B, 5 & 6

Topic One: Tectonic Proce	sses & Hazards	
theoretical frameworks that attempt to explain plate movements. 1.3 Physical processes explain the causes of tectonic hazards.	distribution of tectonic hazards can be explained by plate boundary and other tectonic processes.	Enquiry question 1: tectonic hazards? Key idea
C b b b	i p i	Det
The theory of plate tectonics and its key elements (the earth's internal structure, mantle convection, palaeomagnetism and sea floor spreading, subduction and slab pull). The operation of these processes at different plate margins (destructive, constructive, collision and transform). (2) Physical processes impact on the magnitude and type of volcanic eruption, and earthquake magnitude and focal depth (Benioff zone). Earthquake waves (P, S and L waves) cause crustal fracturing, ground shaking and secondary hazards (liquefaction and landslides). Volcanoes cause lava flows, pyroclastic flows, ash falls, gas eruptions, and secondary hazards (lahars, jökulhlaups). Tsunamis can be caused by sub-marine earthquakes at subduction zones as a result of sea-bed and water column displacement. (3)	The global distribution and causes of earthquakes, volcanic eruptions and tsunamis. (1) The distribution of plate boundaries resulting from divergent, convergent and conservative plate movements (oceanic, continental and combined situations). The causes of intra-plate earthquakes, and volcanoes associated with hot spots from mantle plumes.	Enquiry question 1: Why are some locations more at risk from tectonic hazards? Key idea Detailed content
1.6	15	Enq Key
important to an understanding of contrasting hazard impacts, vulnerability and resilience. Development and governance are important in understanding disaster impact and vulnerability and resilience.		Enquiry question 2: Why do Key idea Detailed 1.4 Disaster a. Defi
C è è è	ë Ç È	Det Wh
Com tsun dura profit the seme eme eme geogo incon inco	the I The inter The erup econ deve	Why do Detailec

		1.4	Enq
vulnerability, resilience and disaster.	occurrence can be explained by the relationship between hazards,	key idea	uiry question 2:
	ь.	a. Det	Why
The social and economic impacts of tectonic hazards (volcanic eruptions, earthquakes and tsunamis) on the people, economy and environment of contrasting locations in the developed emerging and developing world.	of vulnerability and a community's threshold for resilience, the hazard risk equation. The Pressure and Release model (PAR) and the complex inter-relationships between the hazard and its wider context.	Definition of a natural hazard and a disaster, the importance	tonic hazards develop into disasters?
			14

Enquiry question 3: Ho hazards and disasters? Key idea 1.7 Understanding the complex trends and patterns for tectonic disasters helps explain differential impacts. C.	ta w
1.8 Theoretical frameworks can	 a. Prediction and forecasting (P: role of scientists) accuracy depend on the type and location of the tectonic hazard.
be used to understand the predication, impact and	 The importance of different stages in the hazard management cycle (response, recovery, mitigation, preparedness). (P: role of emergency planners) Use of Park's Model to compare the response curve of hazard
1.9 Tectonic hazard impacts can be managed by a	 a. Strategies to modify the event include land-use zoning, hazard – resistant design and engineering defences as well as diversion of lava flows. (P: role of planners, engineers) (7)
variety of mitigation and adaptation strategies, which	 Strategies to modify vulnerability and resilience include hitech monitoring, prediction, education, community preparedness and adaptation. (F: models forecasting disaster impacts with and without modification)
vary in their effectiveness.	 Strategies to modify loss include emergency, short and longer term aid and insurance (<i>P: role of NGOs and insurers</i>) and the actions of affected communities themselves.

Topic Two B: Coastal Landscapes & Change

	proce	iry question . esses cause t	hes I	enquiry question 1: Why are coastal landscapes different and what processes cause these differences?
	Key idea	dea	De	Detailed content
	28.1	The coast, and wider littoral zone,	ö	The littoral zone consists of backshore, nearshore and offshore zones, includes a wide variety of coastal types and is a dynamic zone of rapid change.
		has distinctive features and	Þ.	Coasts can be classified by using longer term criteria such as geology and changes of sea level or shorter term processes such as inputs from rivers, waves and tides.
•		landscapes.		Rocky coasts (high and low relief) result from resistant geology (withstands erosive forces of sea, rain and wind), often in a high-energy environment, whereas coastal plain landscapes (sandy and estuarine coasts) are found near areas of low relief and result from supply of sediment from different terrestrial
	28.2	Geological structure	ė.	Geological structure is responsible for the formation of concordant and discordant coasts.
		influences the development	Þ.	Geological structure influences coastal morphology: Dalmatian and Haff type concordant coasts and headlands and bays on discordant coasts.
		of coastal landscapes at a variety of scales.	Ü	Geological structure (jointing, dip, faulting, folding) is an important influence on coastal morphology and erosion rates, and also on the formation of cliff profiles and the occurrence of micro-features, e.g. caves (*) Glamorgan Heritage Coast). (2)
•	28.3	Rates of coastal recession	ö	Bedrock lithology (igneous, sedimentary, metamorphic) and unconsolidated material (boulder clay) geology are important in understanding rates of coastal recession.
		and stability depend on lithology and	b.	Differential erosion of alternating strata in cliffs (permeable/impermeable, resistant/less resistant) produces complex cliff profiles and influences recession rates. (3)
		other factors.	Ü	Vegetation is important in stabilising sandy coastlines through dune successional development and salt marsh successional development in estuarine areas.

coasta	coastal landscapes?		coastal landscapes?	physical ch
Key idea	lea	Detailed	Detailed content	Key idea
28.4	Marine erosion creates distinctive coastal	a. Diffe beac at a thro	Different wave types (constructive/destructive) influence beach morphology and beach sediment profiles, which vary at a variety of temporal scales from short term (daily) through to longer periods (4)	28.7
	landforms and contributes to coastal	b. The corro	The importance of erosion processes (hydraulic action, corrosion, abrasion, attrition) and how they are influenced by wave type, size and lithology.	
	landscapes.	c. Eros	Erosion creates distinctive coastal landforms (wave cut notches, wave cut platforms, cliffs, the cave-arch-stack-	
•			sculip sequence).	2B.8
	transport and	attac	attack, the process of longshore drift, tides and currents. (5)	
	deposition create	b. Tran	Transportation and deposition processes produce distinctive coastal landforms (beaches, recurved and double spits,	
	distinctive landforms and	offsh	offshore bars, barrier beaches and bars, tombolos and cuspate forelands), which can be stabilised by plant	
	contribute to	Succ	succession.	
	coastal landscapes.	c. The impo	The Sediment Cell concept (sources, transfers and sinks) is important in understanding the coast as a system of dynamic equilibrium, with both negative and positive feedback	
2B.6	Subaerial	a. Wea	Weathering (mechanical, chemical, biological) is important in	28.9
	processes of	sedir	sediment production and influences rates of recession.	
	mass	b. Mass	Mass movement (blockfall, rotational slumping, landslides) is	
	weathering	importar geology.	important on some coasts with weak and/or complex geology.	
	influence	n Macc	Mass movement creates distinctive landforms (rotational	
	coastal landforms and		scars, talus scree slopes, terraced cliff profiles).	
	contribute to			
	coastal			
	landscapes.			

Key idea	dea	Def	(ey idea Detailed content
28.7	Sea level change influences coasts on	٥	Longer-term sea level changes result from a complex interplay of factors both eustatic (ice formation/melting, thermal changes) and isostatic (post glacial adjustment, subsidence, accretion and tectonics).
	different timescales.	Þ.	Sea level change has produced emergent coastlines (raised beaches with fossil cliffs) and submergent coastlines (rias, fjords and Dalmatian). (6)
		Ü	Contemporary sea level change from global warming or tectonic activity is a risk to some coastlines.
28.8	Rapid coastal retreat causes threats to	'n	Rapid coastal recession is caused by physical factors (geological and marine) but can be influenced by human actions (dredging or coastal management) (% the Nile Delta
	people at the coast.		or Guinea coastline or Californian coastline). (A: actions of different players may alter natural systems)
		è	Subaerial processes (weather and mass movement) work together to influence rates of coastal recession.
		C	Rates of recession are not constant and are influenced by
			different factors both short- and longer term (wind direction/fetch, tides, seasons, weather systems and occurrence of storms). (7)
2B.9	Coastal flooding is a	ņ	Local factors increase flood risk on some low-lying and estuarine coasts (height, degree of subsidence, vegetation
	significant and increasing risk		removal); global sea level rise further increases risk (� Bangladesh or the Maldives).
	for some coastlines.	Þ.	Storm surge events can lead to severe coastal flooding with dramatic short-term impacts (depressions, tropical cyclones).
		C	Climate change may increase coastal flood risk (frequency
			and magnitude of storms, sea level rise) but the pace and magnitude of this threat is uncertain. (F: this risk is creating an uncertain future and needs mitigation and

(A: attitudes of differing players may vary)	
emerging countries) (A Happisburgh and Chittagong).	
groups) with perceived winners and losers in countries at	
(homeowners, local authorities, environmental pressure	
c. Policy decisions can lead to conflicts between different players	_
the decision-making process.	
Environmental Impact Assessment (EIA) are used as part of	
social reasons); Cost Benefit Analysis (CBA) and	(ICZM).
feasibility, environmental sensitivity, land value, political and	management
The Line) are based on complex judgements (engineering	coastal zone
	integrated
b. Shoreline Management Policy decisions (No Active	
and use holistic ICZM strategies.	managed by
world, countries are developing schemes that are sustainable	increasingly
 a. Coastal management increasingly uses the concept of littoral cells to manage extended areas of coastline. Throughout the 	2B.12 Coastlines are
(F: mitigation and adaptation will both be needed for future stability)	
implementation can lead to local conflicts in many countries.	
threats (increased storm events, rising sea levels) but its	
 Sustainable management is designed to cope with future 	
manage risks caused by changes in sea-level. (9)	flooding.
with physical systems and processes to protect coasts and	recession and
	coastal
b. Soft engineering approaches (beach nourishment, cliff re-	associated with
consequences)	risks
(A: actions by different players may have unforeseen	managing the
and directly after physical processes and systems. (8)	approaches to
 Hard engineering approaches (groynes, sea walls, rip rap, revetments, offshore breakwaters) are economically costly 	2B.11 There are
 Climate change may create environmental refugees in coastal areas. 	communities.
both developing and developed countries.	consequences
economic and social consequences for coastal communities in	serious
b. Coastal flooding and storm surge events can have serious) have
especially in areas of dense coastal developments.	coastal
amenity value) from coastal recession can be significant,	recession and
 Economic losses (housing, businesses, agricultural land, infrastructure) and social losses (relocation, loss of livelihood. 	2B.10 Increasing
Detailed content	Key idea
	all players?
Enquiry question 4: How can coastlines be managed to meet the needs of	Enquiry question 4:

Topic Five: The Water Cycle & Water Insecurity

	5.2		Key 5.1
cycle.	The drainage basin is an open system within the global hydrological	enormous importance to life on earth	Key idea 5.1 The global hydrological cycle is of
Ç b	ō	c è	Det De
Physical factors within drainage basins determine the relative importance of inputs, flows and outputs (climate, soils, vegetation, geology, relief). Humans disrupt the drainage basin cycle by accelerating processes (deforestation, changing land use) and creating new water storage reservoirs or by abstracting water. (*Amazonia*)	The hydrological cycle is a system of linked processes: inputs (precipitation patterns and types: orographic, frontal, convectional) flows (interception, infiltration, direct runoff, saturated overland flow, throughflow, percolation, groundwater flow) and outputs (evaporation, transpiration and channel flow)	The relative importance and size (percentage contribution) of the water stores (oceans, atmosphere, biosphere, cryosphere, groundwater and surface water) and annual fluxes between atmosphere, ocean and land. The global water budget limits water available for human use and water stores have different residence times; some stores are non-renewable (fossil water or cryosphere losses).	Key idea Detailed content 5.1 The global a. The global hydrological cycle's operation as a closed system hydrological (inputs, outputs, stores and flows) driven by solar energy and cycle is of gravitational potential energy. (1)

Enquiry question 1: What are the processes operating within the hydrological cycle from global to local scale?				
Key	idea	Det	tailed content	
5.3	The hydrological cycle influences water budgets and river systems at a	a. b.	Water budgets which show the annual balance between inputs (precipitation) and outputs (evapotranspiration) and their impact on soil, water availability and are influenced by climate type (tropical temperate or polar examples). (2) River regimes indicate the annual variation of discharge of a	
local scale.	local scale.		river and result from the impact of climate, geology and soils as shown in regimes from contrasting river basins. (③ Yukon, Amazon, Indus). (3)	
		c.	The shape of storm hydrographs depends on physical features of drainage basins (size, shape, drainage density, rock type, soil, relief and vegetation) as well as human factors (land use and urbanisation). (P: the role of planners in managing land use). (4)	

Enquiry question 2: What factors influence the hydrological system over short- and long-term timescales?				
Key	idea	Detailed content		
5.4	Deficits within the hydrological cycle result from	 The courses of drought, both meteorological and hydrological: short-term precipitation deficit, longer term trends, and ENSO cycles. (5) (6) 		
	physical processes but can have	 The contribution human activity makes to the risk of drought: over-abstraction of surface water resources and ground water aquifers. (Sahelian or Australia drought) 		
	significant impacts.	 The impacts of drought on ecosystem functioning (wetlands, forest stress) and the resilience of these ecosystems. 		
5.5	Surpluses within the hydrological cycle can lead to	 Meteorological causes of flooding, including intense storms leading to flash flooding, unusually heavy or prolonged rainfall, extreme monsoonal rainfall and snowmelt. (5) (6) 		
	flooding, with significant impacts for	 Human actions that can exacerbate flood risk (changing land use within the river catchment, mismanagement of rivers using hard engineering systems.) 		
	people.	 Damage from flooding has both environmental impacts (soils and ecosystems) and socio-economic impacts (economic activity, infrastructure and settlement). (UK flood events 2007 or 2012) 		
5.6	Climate change may have significant impacts on the hydrological cycle globally and locally.	 Climate change affects inputs and outputs within the hydrological cycle: trends in precipitation and evaporation. 		
		 Climate change affects stores and flows, size of snow and glacier mass, reservoirs, lakes, amount of permafrost, soil moisture levels as well as rates of runoff and stream flow. 		
		c. Climate change resulting from short-term oscillations (ENSO cycles) and global warming increase the uncertainty in the system; this causes concerns over the security of water supplies. (F: projections of future drought and flood risk)		

Enquiry question 3:	How does water insecurity occur and why i	is it
becoming such a glo	obal issue for the 21st century?	

Key idea		Det	ailed content
5.7	There are physical causes and human causes of water insecurity.	а.	The growing mismatch between water supply and demand has led to a global pattern of water stress (below 1,700 m³ per person) and water scarcity (below 1000 m³ per person). (7)
		b.	The causes of water insecurity are physical (climate variability, salt water encroachment at coast) as well as human (over abstraction from rivers, lakes and groundwater aquifers, water contamination from agriculture, industrial water pollution).
		c.	The finite water resource faces pressure from rising demand (increasing population, improving living standards, industrialisation and agriculture), which is increasingly serious in some locations and is leading to increasing risk of water insecurity. (F: projections of future water scarcity)
5.8	There are consequences and risks	a.	The causes of and global pattern of physical water scarcity and economic scarcity and why the price of water varies globally. (8)
	associated with water insecurity.	b.	The importance of water supply for economic development (industry, energy supply, agriculture) and human wellbeing (sanitation, health and food preparation); the environmental and economic problems resulting from inadequate water.
		c.	The potential for conflicts to occur between users within a country, and internationally over local and trans-boundary water sources (Nile or Mekong). (P: role of different players). (9)
5.9	different approaches to managing water supply, some more sustainable than others.	a.	The pros and cons of the techno-fix of hard engineering schemes to include water transfers, mega dams and desalination plants (*) Water transfers in China).
		b.	The value of more sustainable schemes of restoration of water supplies and water conservation (smart irrigation, recycling of water) (Singapore). (A: contrasting attitudes to water supply)
		c.	Integrated drainage basin management for large rivers (③ Nile or Colorado) and water sharing treaties and frameworks (United Nations Economic Commission for Europe (UNECE), Water Convention, Helsinki, and the Water Framework Directive and Hydropower, Berlin). (P: role of players in reducing water conflict risk)

Topic Six: The Carbon Cycle & Energy Security

Enquiry question 1: How does the carbon cycle operate to maintain planetary health?			
Key idea De		tailed content	
6.1 Most global carbon is locked in terrestrial stores as part of		The biogeochemical carbon cycle consists of carbon stores of different sizes (terrestrial, oceans and atmosphere), with annual fluxes between stores of varying size (measured in Pg/Gt), rates and on different timescales. (1)	
the long-term geological cycle.	b.	Most of the earth's carbon is geological, resulting from the formation of sedimentary carbonate rocks (limestone) in the oceans and biologically derived carbon in shale, coal and other rocks.	
	c.	Chemical weathering removes carbon from silicate rocks. The carbon ends up in the ocean as carbonate rock. Carbon is released via outgassing at ocean ridges, hotspot volcanoes and subduction zones.	
6.2 Biological processes sequester carbon on land and in	a.	Phytoplankton sequester atmospheric carbon during photosynthesis in surface ocean waters; carbonate shells/tests move into the deep ocean water through the carbonate pump and action of the thermohaline circulation.	
the oceans on shorter timescales.	b.	Terrestrial primary producers sequester carbon during photosynthesis; some of this carbon is returned to the atmosphere during respiration by consumer organisms.	
	c.	Biological carbon can be stored as dead organic matter in soils, or returned to the atmosphere via biological decomposition over several years.	

	Enquiry question 1: How does the carbon cycle operate to maintain planetary health?			
Key	idea	Det	ailed content	
6.3	A balanced carbon cycle is important in sustaining other	а.	The concentration of atmospheric carbon (carbon dioxide and methane) strongly influences the natural greenhouse effect, which in turn determines the distribution of temperature and precipitation. (2)	
	earth systems but is increasingly altered by human	b.	Ocean and terrestrial photosynthesis play an important role in regulating the composition of the atmosphere. Soil health is influenced by stored carbon, which is important for ecosystem productivity.	
	activities.	c.	The process of fossil fuel combustion has altered the balance of carbon pathways and stores with implications for climate, ecosystems and the hydrological cycle.	

Enquiry question 2: What are the consequences for people and the environment of our increasing demand for energy?

Key idea		Det	ailed content
6.4	Energy security is a key goal for countries, with	a.	Consumption (per capita and in terms of units of GDP) and energy mix (domestic and foreign, primary and secondary energy, renewable versus non-renewable). (3)
	most relying on fossil fuels.	b.	Access to and consumption of energy resources depends on physical availability, cost, technology, public perception, level of economic development and environmental priorities (**) national comparisons: USA versus France).
		c.	Energy players (P: role of TNCs, The Organisation of the Petroleum Exporting Countries (OPEC), consumers, governments) have different roles in securing pathways and energy supplies.
6.5	Reliance on fossil fuels to drive economic	a.	There is a mismatch between locations of conventional fossil fuel supply (oil, gas, coal) and regions where demand is highest, resulting from physical geography.
	development is still the global norm.	b.	Energy pathways (pipelines, transmission lines, shipping routes, road and rail) are a key aspect of security but can be prone to disruption especially as conventional fossil fuel sources deplete (Russian gas to Europe). (4)
		c.	The development of unconventional fossil fuel energy resources (tar sands, oil shale, shale gas, deep water oil) has social costs and benefits, implications for the carbon cycle, and consequences for the resilience of fragile environments. (**) Canadian tar sands, USA fracking, Brazilian deep water
			oil) (P: role of business in developing reserves, versus environmental groups and affected communities)
6.6	alternatives to fossil fuels but each has costs and benefits.	a.	Renewable and recyclable energy (nuclear power, wind power and solar power) could help decouple fossil fuel from economic growth; these energy sources have costs and benefits economically, socially, and environmentally and in terms of their contribution they can make to energy security. (*) changing UK energy mix)
		b.	Biofuels are an alternative energy source that are increasing globally; growth in biofuels however has implications for food supply as well as uncertainty over how 'carbon neutral' they are. (Biofuels in Brazil) (5)
		c.	Radical technologies, including carbon capture and storage and alternative energy sources (hydrogen fuel cells, electric vehicles) could reduce carbon emissions but uncertainty exists as to how far this is possible.

global climate system?				
Key idea	Detailed content			
6.7 Biological carbon cycles and the water cycle are threatened by human activity.	Growing demand for food, fuel and other resources globally has led to contrasting regional trends in land-use cover (deforestation, afforestation, conversion of grasslands to farming) affecting terrestrial carbon stores with wider implications for the water cycle and soil health. (6)			
	 Ocean acidification, as a result of its role as a carbon sink, is increasing due to fossil fuel combustion and risks crossing the critical threshold for the health of coral reefs and other marine ecosystems that provide vital ecosystem services. 			
	c. Climate change, resulting from the enhanced greenhouse effect, may increase the frequency of drought due to shifting climate belts, which may impact on the health of forests as carbon stores. (Amazonian drought events)			
6.8 There are implications for human wellbeing from the degradation of the water and	a. Forest loss has implications for human wellbeing but there is evidence that forest stores are being protected and even expanded, especially in countries at higher levels of development (environmental Kuznets' curve model). (A: attitudes of global consumers to environmental issues)			
carbon cycles.	 Increased temperatures affect evaporation rates and the quantity of water vapour in the atmosphere with implications for precipitation patterns, river regimes and water stores (cryosphere and drainage basin stores) (Arctic) (F: uncertainty of global projections). (7) 			
	c. Threats to ocean health pose threats to human wellbeing, especially in developing regions that depend on marine resources as a food source and for tourism and coastal protection.			
6.9 Further planetary warming risks large-scale release of stored carbon, requiring responses from different players at different	a. Future emissions, atmospheric concentration levels and climate warming are uncertain owing to natural factors (the role of carbon sinks), human factors (economic growth, population, energy sources) and feedback mechanisms (carbon release from peatlands and permafrost, and tipping points, including forest die back and alterations to the thermohaline circulation). (8) (F: uncertainty of global projections)			
scales.	 Adaptation strategies for a changed climate (water conservation and management, resilient agricultural systems, land-use planning, flood-risk management, solar radiation management) have different costs and risks. 			
	c. Re-balancing the carbon cycle could be achieved through mitigation (carbon taxation, renewable switching, energy efficiency, afforestation, carbon capture and storage) but this requires global scale agreement and national actions both of which have proved to be problematic. (A: attitudes of different countries, TNCs and people)			

Enquiry question 3: How are the carbon and water cycles linked to the

Paper Two Specification - Topics 3, 4A, 7 & 8A

Topic Three: Globalisation

	Enquiry question 1: What are the causes of globalisation and why has it accelerated in recent decades?				
Key	idea	Det	ailed content		
3.1	Globalisation is a long-standing process which	a.	Globalisation involves widening and deepening global connections, interdependence and flows (commodities, capital, information, migrants and tourists). (1)		
	has accelerated because of rapid developments in transport,	b.	Developments in transport and trade in the 19th century (railways, telegraph, steam-ships) accelerated in the 20th century (jet aircraft, containerisation), contributing to a 'shrinking world'.		
	and businesses.	c.	The 21st century has been dominated by rapid development in ICT and global communication (mobile phones, internet, social networking, electronic banking, fibre optics), lowering communication costs and contributing to time-space compression.		
3.2	Political and economic decision making are important factors in the acceleration of globalisation.	a.	International political and economic organisations (P: role of World Trade Organization (WTO), International Monetary Fund (IMF), World Bank) have contributed to globalisation through the promotion of free trade policies and foreign direct investment (FDI).		
		b.	National governments are key players in terms of promoting free trade blocs (<i>P: role of European Union (EU), The Association of Southeast Asian Nations (ASEAN)</i>) and through polices (free-market liberalisation, privatisation, encouraging business start-ups). (<i>P: role of governments in economic liberalisation</i>)		
		c.	Special economic zones, government subsidies and attitudes to FDI (③ China's 1978 Open Door Policy) have contributed to the spread of globalisation into new global regions (P: role of governments in attracting foreign direct investment (FDI))		

	uiry question 1: elerated in recer		at are the causes of globalisation and why has it ecades?
Key	idea	De	tailed content
3.3	Globalisation has affected some places and	a.	Degree of globalisation varies by country and can be measured using indicators and indices (AT Kearney index, KOF index). (2)
	organisations more than others.	b.	TNCs are important in globalisation (P: role of TNCs) both contributing to its spread (global production networks, glocalisation and the development of new markets) and taking advantage of economic liberalisation (outsourcing and offshoring).
		c.	There are physical, political, economic and environmental reasons why some locations remain largely 'switched off' from globalisation (*) North Korea or Sahel countries). (3)

Enquiry question 2: What are the impacts of globalisation for countries, different groups of people and cultures and the physical environment?

Key idea	Detailed content
3.4 The global shift has created winners and losers for people and the physical environment.	a. The movement of the global economic centre of gravity to Asia via the global shift of manufacturing (China) and outsourcing of services (India) can lead to changes in the built environment that can bring benefits (infrastructure investment, waged work, poverty reduction, education and training) but also costs (loss of productive land, unplanned settlements, environmental and resource pressure).
	 Some communities in developing countries have experienced major environmental problems (including air and water pollution, land degradation, over-exploitation of resources, and loss of biodiversity), which impact on people's health and wellbeing.
	 Some deindustrialised regions in developed countries face social and environmental problems as a result of economic restructuring (dereliction, contamination, depopulation, crime and high unemployment). (4)
3.5 The scale and pace of economic migration has increased as the	 a. Rural-urban migration (push and pull factors), and/or natural increase, is responsible for the growth of megacities (③ Mumbai or Karachi); rapid urban growth creates social and environmental challenges. (5)
world has become more interconnected, creating consequences for	b. International migration has increased in global hub cities and regions, deepening interdependence between regions (elite migration (Russian oligarchs to London) and mass low- wage economic migration (India to UAE or the Philippines to Saudi Arabia)).
people and the physical environment.	 Migration has economic, social, political and environmental costs and benefits for both host and source locations.
3.6 The emergence of a global culture, based on western ideas, consumption, and attitudes towards the physical environment, is	a. Cultural diffusion occurs as a result of globalisation; TNCs, global media corporations (P: role of TNCs), tourism and migration create and spread an increasingly 'westernised' global culture which impacts on both the environment and people (Changing diets in Asia). The spread of a global culture has also led to new awareness of opportunities for disadvantaged groups (Athletes at the Rio 2016 Summer Paralympics) particularly in emerging and developing countries. (P: opportunities for these groups) (6)
one outcome of globalisation.	 In some locations, cultural erosion (loss of language, traditional food, music, clothes, social relations (*) loss of tribal lifestyles in Papua New Guinea) has resulted in changes to the built and natural environment (de-valuing local and larger-scale ecosystems).
	 c. Concern about cultural impacts, economic and environmental exploitation has led to opposition to globalisation from some groups. (A: attitudes of pro- and anti- globalisation groups, environmental movement)

Enquiry question 3: What are the consequences of globalisation for global development and the physical environment and how should different players respond to its challenges?

Detailed content
a. Economic measures (both single and composite indices) of development (income per capita, economic sector balance) contrast with those focused on social development (Human Development Index (HDI), Gender Inequality Index (GII)) and environmental quality (air pollution indices). (7)
 Trends in widening income inequality, globally and nationally (measured using the Gini Coefficient), suggest globalisation has created winners and losers for people and physical environments between and within developed, emerging and developing economies. (8)
c. Contrasting trends in economic development and environmental management between global regions since 1970 indicate differential progress that can be related to the outcomes from globalisation.
a. Open borders, deregulation and encouragement of foreign direct investment has created culturally mixed societies and thriving migrant diasporas in some locations, but tensions have resulted elsewhere (Rise of extremism in Europe and trans-boundary water conflicts in south-east Asia).
b. Attempts have been made in some locations to control the spread of globalisation by censorship (China or North Korea), limiting immigration (UK or Japan) and trade protectionism. (P: role of government) (A: attitudes of pro- and anti-immigration groups)
c. Some groups seek to retain their cultural identity within countries and seek to retain control of culture and physical resources (*) First Nations in Canada), whereas others embrace its economic advantages.
a. Local groups and NGOs promote local sourcing (Transition towns) as one response to globalisation by increasing sustainability (A: actions of local pressure groups); this has economic, social and environmental costs and benefits.
 Fair trade and ethical consumption schemes may reduce the environmental degradation, the inequalities of global trade and improve working conditions for some people. (A: actions of NGOs and pressure groups)
c. Recycling has a role in managing resource consumption and ecological footprints, but its use varies by product and place (*) local authorities in the UK or local NGOs such as Keep Britain Tidy). (F: environmental consequences of different patterns of resource consumption)

Topic Four A: Regenerating Places

An in	Enquiry question 1: How and why do places vary? An in-depth study of the local place in which you live or study and one contrasting place			
Key i		Detailed content		
4A.1	Economies can be classified in different ways and vary from	 Economic activity can be classified by sector (primary, secondary, tertiary and quaternary) and also by type of employment (part-time/full-time, temporary/permanent, employed/self-employed. 		
	place to place.	 There are differences in economic activity (employment data and output data) and this is reflected through variation in social factors (health, life expectancy and levels of education). (1) 		
		 The inequalities in pay levels across economic sectors and ir different types of employment are reflected in quality of life indices. 		
		low and why do places vary? the local place in which you live or study and one		
Key idea		Detailed content		
4A.2	Places have changed their function and characteristics	 Over time, places have changed their functions (administrative, commercial, retail and industrial) and demographic characteristics (gentrification, age structure and ethnic composition). 		
	over time.	 Reason for changes in a place might be explained by physical factors, accessibility and connectedness, historical development and the role of local and national planning. (2) 		
		Change can be measured using employment trends, demographic changes, land use changes and levels of deprivation (income deprivation, employment deprivation, health deprivation, crime, quality of the living environment, abandoned and derelict land). (3)		
4A.3	Past and present connections have shaped the economic and social	a. Regional and national influences have shaped the characteristics of your chosen places. These places can be represented in a variety of different forms, giving contrasting images to that presented more formally and statistically. How the lives of students and those of others are affected by this continuity and change, both real and imagined.		
	characteristics of your chosen places.	International and global influences that have shaped your chosen places. These places can be represented in a variety of different forms, giving contrasting images to that presented more formally and statistically. How the lives of students and those of others are affected by this continuity and change, both real and imagined. (P: increasing roles o TNCs and IGOs)		
		c. Consideration of the way in which economic and social changes in your chosen places have influenced people's identity. (4) (A: Attitudes on changes range from cultural erosion to enrichment)		

Enqu	Enquiry question 2: Why might regeneration be needed?		
Key i	dea	Det	tailed content
4A.4	Economic and social inequalities changes people's perceptions of an area.	a.	Successful regions (San Francisco Bay area) have high rates of employment, inward migration (internal and international) and low levels of multiple deprivation but also high property prices and skill shortages in both urban and rural areas.
		b.	In some regions (The Rust Belt, USA) economic restructuring has triggered a spiral of decline, which includes increasing levels of social deprivation (education, health, crime, access to services and living environment) in both deindustrialised urban areas and rural settlements once dominated by primary economic activities.
		c.	There are priorities for regeneration due to significant variations in both economic and social inequalities (gated communities, 'sink estates', commuter villages, declining rural settlements).
4A.5	There are significant variations in the lived experience of place and engagement with them.	a.	There are wide variations in levels of engagement in local communities (local and national election turnout, development and support for local community groups). (A: local communities vary in attitudes)
		b.	Lived experience of, and attachment to, places varies according to age, ethnicity, gender, length of residence (new migrants, students) and levels of deprivation; these in turn impact on levels of engagement. (A: Attachment to places influence attitudes)
		c.	Conflicts can occur among contrasting groups in communities that have different views about the priorities and strategies for regeneration, these have complex causes (lack of political engagement and representation, ethnic tensions, inequality and lack of economic opportunity). (P: Players vary attitudes(A) and may have contrasting approaches (F)
4A.6	There is a	a.	The use of statistical evidence to determine the need for
	range of ways to evaluate the need for regeneration.	b.	regeneration in your chosen local place. (*) (5) Different media can provide contrasting evidence, questioning the need for regeneration in your chosen local place. (*) (6) How different representations of your chosen local place could
		c.	influence the perceived need for regeneration. (3) (7)

Enqu	Enquiry question 3: How is regeneration managed?		
Key i	dea	Det	ailed content
4A.7	UK government policy decisions play a key role in	a.	Infrastructure investment (high speed rail, airport development) in order to maintain growth and improve accessibility to regenerate regions. (P: national government facilitate regeneration often in partnerships with charities and developers)
	regeneration.	b.	Rate and type of development (planning laws, house building targets, housing affordability, permission for 'fracking') affecting economic regeneration of both rural and urban regions. (A: Government actions may prioritise national over local needs and opinions.)
		c.	UK government decisions about international migration and the deregulation of capital markets (*) enabling foreign investment in prime London real estate) have significant impacts on the potential for growth and both direct and indirect investment. (P: Government may create open or closed doors policies)
4A.8	Local government policies aim to represent areas as being	a.	Local governments compete to create sympathetic business environments with local plans designating areas for development for a range of domestic and foreign investors (③ Science and technology parks). (A: the actions of local authorities will affect their success)
inward	attractive for inward investment.	b.	Local interest groups (Chambers of Commerce, local preservation societies, trade unions) play a key role in decision-making about regeneration; there are often tensions between groups that wish to preserve environments and those that seek change. (*) London Olympics 2012) (A: differing attitudes may cause conflicts)
		c.	Urban and rural regeneration strategies include retail-led plans, tourism, leisure and sport (③ London Olympics 2012), public/private rural diversification (④ Powys Regeneration Partnership).
4A.9	Rebranding attempts to represent	a.	Rebranding involves re-imaging places using a variety of media to improve the image of both urban and rural locations and make them more attractive for potential investors.
	areas as being more attractive by changing public perception of them.	b.	For UK deindustrialised cities, rebranding can stress the attraction of places, creating specific place identity building on their industrial heritage; this can attract national and international tourists and visitors (Glasgow 'Scotland with Style'). (8)
		c.	There are a range of rural rebranding strategies in the post- production countryside based on heritage and literary associations, farm diversification and specialised products, outdoor pursuits and adventure in both accessible and remote areas; these strategies are intended to make these places more attractive to national and international tourists and visitors (*) 'Brontë country, Kielder Forest).

Topic Seven: Superpowers

Enquiry question 1: over time?	Enquiry question 1: What are superpowers and how have they changed over time?	Enquiry question 2: economy, political s	What are the impacts of superpowers oystems and the physical environment?
Kev idea	Detailed content	Key idea	Detailed content
ויכן ומכנו		7.4 Superpowers have	a. Superpowers influence the global econom
7.1 Geopolitical	a. Superpowers, emerging and regional powers can be defined		
from a range of	using contrasting characteristics (economic, political, military, cultural, demographic and access to natural resources). (1)	global economic	b. TNCs are dominant economic forces in the
human and physical	 Mechanisms for maintaining power sit on a spectrum from 'hard' to 'soft' power, which vary in their effectiveness. 	system.	and economic and cultural globalisation in technology (patents) and trade patterns.
characteristics of superpowers.	 The relative importance of these characteristics and mechanisms for maintaining power has changed over time (Markinder's pen-strategic location theory) 		c. Global cultural influence (the arts, food the westernisation' is an important aspect of economic influence and technology.
7.2 Patterns of power change over time	 The maintenance of power during the imperial era by direct colonial control (British Empire, multipolar world 1919–1939). 	7.5 Superpowers and emerging nations play a key role in	 Superpowers and emerging nations play a action (crisis response, conflict, climate check) powerful countries as 'global police')
and can be uni-, bi- or multi-polar.	 Multi-faceted, indirect control (political, economic, military, cultural) including neo-colonial mechanisms has become more important (Cold War era; emergence of China as a potential rival to the USA's hegemony). (2) 	international decision making concerning people and the physical environment.	 Alliances, both military (North Atlantic Tre (NATO), The Australia, New Zealand and I Security Treaty (ANZUS) and economic (E Free Trade Agreement (NAFTA), ASEAN) and are (IPCC) increase interdependence and are
	 Different patterns of power bring varying degrees of geopolitical stability and risk. 		geostrategy and global influence. c. The UN (Security Council, International Connections and climate change
7.3 Emerging powers vary in their	 A number of emerging countries, including Brazil, Russia, India and China (BRIC) and other G20 members, are 		important to global geopolitical stability. (attitudes of global IGOs)
influence on people and the physical	considered increasingly important to global economic and political systems, as well as global environment governance (UN Climate Change Conference).	7.6 Global concerns about the physical environment are disproportionately	Superpower resource demands (food, foss minerals) can cause environmental degracarbon emissions contribute disproportion warming. (4)
environment, which can change rapidly over time.	 Each has evolving strengths and weaknesses (economic, political, military, cultural, demographic and environmental) that might inhibit or advance their economic and geopolitical role in the future. 	influenced by superpower actions.	 There are differences in the willingness to China, and Russia) to reduce carbon emis global agreements on environmental issue and actions of different countries)
	 Development Theory (World Systems Theory, Dependency Theory, Modernisation Theory) can be used to help explain changing patterns of power. 		c. Future growth in middle-class consumptio superpowers has implications for the avail key resources (rare earths, oil, staple graiwell as for the physical environment.

Superpowers have	idea	nomy, political sys
Superpowers have a. Superpowers influence the global economy (promoting free	Detailed content	nomy, political systems and the physical environment?

- of power, linked to er and wealth) the media) and
- change). (P: role of a key role in global
- re important in (EU, North American reaty Organisation and environmental United States
- nge conferences) are Court of Justice, and (A: actions and
- issions and reach to act (USA, EU, radation and their ssil fuels, and onately to global
- rains and water), as ailability and cost of ion in emerging ues. (A: attitudes

Enquiry question 3: What spheres of influence are contested by superpowers and what are the implications of this?

Key	idea	Detailed content
1	Global influence is contested in a number of different	a. Tensions can arise over the acquisition of physical resources (Arctic oil and gas) where ownership is disputed and disagreement exists over exploitation. (A: attitudes and actions in relation to resources)
	economic, environmental and political	 The global system of intellectual property rights can be undermined by counterfeiting, which strains trade relations and TNC investment.
	spheres.	c. Political spheres of influence can be contested leading to tensions over territory and physical resources (South and East China Seas) and in some cases resulting in open conflict (Western Russia/Eastern Europe) with implications for people and physical environments.
7.8	Developing nations have changing relationships with superpowers with	a. Developing economic ties between emerging powers and the developing world (China and African nations) increase interdependence, generate environmental impacts and bring opportunities and challenges. (P: role of emerging powers)
	consequences for people and the physical environment.	 The rising economic importance of certain Asian countries (China or India) on the global stage increases the geopolitical influence of the region but also creates economic and political tensions within the region. (5)
		c. Cultural, political, economic and environmental tensions in the Middle East represent an ongoing challenge to superpowers and emerging powers due to complex geopolitical relations combined with the supply of vital energy resources. (A: contrasting cultural ideologies)
7.9	Existing superpowers face ongoing economic restructuring, which challenges their power.	 Economic problems (debt, unemployment, economic restructuring, social costs) represent an ongoing challenge to the USA and EU.
		 The economic costs of maintaining global military power (naval, nuclear, air power, intelligence services) and space exploration are questioned in some existing superpowers.
		c. The future balance of global power in 2030 and 2050 is uncertain and there are a range of possible outcomes (continued USA dominance, bi-polar and multi-polar structures). (F: uncertainty over future power structures) (6)

Topic Eight A: Health, Human Rights & Intervention

Enquiry question 1: What is human development and why do le	evels vary
from place to place?	

from place to place?			
Кеу і	dea	Detailed content	
8A.1	Concepts of human development are complex and contested.	a. Human development has traditionally been measured using the growth of GDP as an end in itself but the relationship between human contentment and levels of wealth and inco is complex (Happy Planet Index) and many dominant mode are contested (*) Sharia law or Bolivia under Evo Morales). (1)	me els
		in Improvements in environmental quality, health, life expectancy and human rights are seen by some (Rosling) a more significant goals for development while economic growth is often the best means of delivering them.	as
		c. Education is central to economic development (human capital) and to the understanding and assertion of human rights; this view is, however, not universally shared (attitute to gender equality in education) as both access to education and standards of achievement vary greatly among countrie (The United Nations Educational, Scientific and Cultural Organisation (UNESCO).	n
nota varia hum and	There are notable variations in human health and life	a. There are considerable variations in health and life expectancy in the developing world that are explained by differential access to basic needs such as food, water suppl and sanitation, and which impact particularly on levels of infant and maternal mortality. (2)	ly
	expectancy.	 Variations in health and life expectancy in the developed world are largely a function of differences in lifestyles, leve of deprivation and the availability, cost and effectiveness of medical care. (2) 	
		There are significant variations in health and life expectance within countries (UK or Brazil) that can be related to eth variations (Aboriginal peoples in Australia) and income levels and inequalities, which, in turn, impact on lifestyles.	nnic

Enquiry question 1: What is human development and why do levels vary from place to place?

from	from place to place?	
Key i	dea	Detailed content
8A.3	Governments and International Government Organisations play a	a. The relationship between economic and social development is complex and dependent on decisions made by governments on the importance of social progress; this ranges from welfare states with high levels of social spending to totalitarian regimes run by elites with low levels of spending on health and education. (3)
	significant role in defining development targets and policies.	b. The dominant IGOs (World Bank, IMF, WTO) have traditionally promoted neo-liberal views of development based on the adoption of free trade, privatisation and deregulation of financial markets but also, recent programmes have been aimed at improving environmental quality, health, education and human rights.
		c. Progress against the United Nation's Millennium Development Goals (MDGs) has been mixed in terms of individual countries, global regions and targets; the UN post-2015 development agenda expands on the MDGs, setting new goals to include sustainable development.

Enquiry question 2: Why do human rights vary from place to place?					
Key idea		Detailed content			
8A.4	Human rights have become important aspects of both international law and international agreements.	a.	The Universal Declaration of Human Rights (UDHR) is a statement of intent and a framework for foreign policy statements to explain economic or military intervention but not all states have signed the Declaration.		
		b.	The European Convention on Human Rights (ECHR) was drafted by the nations of the Council of Europe to help prevent conflict and integrated into the UK by the Human Rights Act of 1998; the ECHR remains controversial as some see it as an erosion of national sovereignty.		
		c.	The Geneva Convention forms a basis in international law for prosecuting individuals and organisations who commit war crimes and is endorsed by 196 countries; however few cases come to trial and over 150 countries continue to engage in torture.		
8A.5	There are significant differences between countries in both their definitions and protection of human rights.	a.	Some states (③) frequently invoke human rights in international forums and debates whilst others prioritise economic development over human rights and defend this approach (④).		
		b.	Some superpowers and emerging powers have transitioned to more democratic governments but the degree of democratic freedom varies (③ comparison of an authoritarian and a democratic system); the protection of human rights and degree of freedom of speech varies.		
		c.	Levels of political corruption vary and can be measured (Index of Corruption); high levels of corruption are a threat to human rights as the rule of law can be subverted. (4)		
8A.6	There are significant variations in human rights within countries, which are reflected in different levels of social development.	a.	In some states (post-colonial states) there are significant groups, defined by gender and/or ethnicity that have had fewer rights than the dominant group.		
		b.	Differences in rights are frequently reflected in differences in levels of health and education (indigenous populations in both North and South America).		
		c.	A demand for equality from both women and ethnic groups has been an important part of the history of many states in recent years (③ Afghanistan, Australia, Bolivia) with progress taking place at different rates.		

Enquiry question 3: How are human rights used as arguments for political and military intervention?

Key idea		Detailed content
8A.7	There are different forms of geopolitical intervention in defence of human rights.	There is a wide range of geopolitical interventions to address development and human rights issues: development aid, trade embargoes, military aid, indirect and direct military action.
		 Interventions are promoted by IGOs, national governments and NGOs (Amnesty International, Human Rights Watch) but there is seldom consensus about the validity of these interventions.
		Some Western governments frequently condemn human rights violations and use them as conditions for offering aid, negotiating trade agreements, and as a reason for military intervention, which challenge ideas of national sovereignty (3).
8A.8	Some development is focused on improving both human rights and human welfare but other development has very negative environmental and cultural impacts.	 Development aid takes many forms from charitable gifts to address the impacts of hazards (Haiti) administered both by NGOs (Oxfam or Christian Aid) and national governments, to IGOs offering loans. (5)
		The impact of development aid is contested, successes include progress in dealing with life-threatening conditions (malaria) and improvements in some aspects of human rights (gender equality) but critics suggest that it encourages dependency, and promotes corruption and the role of the elite at the expense of human rights and minority groups. (6)
		Some economic development, both by superpowers and TNCs, has very serious impacts on the environment in which minority groups live and disregards their human rights to their land and culture (*) oil in the Niger Delta or Peruvian Amazon, and land grabs in East Africa). (7)
8A.9	Military aid and both direct and indirect military intervention are frequently justified in terms of human rights.	 Global strategic interests might drive military interventions but are often justified by the protagonists in terms of human rights (*).
		 Military aid, both in terms of training personnel and weapons sales, is sometimes used to support countries that themselves have questionable human rights records ([*]).
		Direct military intervention is increasingly part of a 'war on terror', which is partially justified as promoting human rights of minority communities (*) but is compromised by the use of torture by combatant states that have signed the Declaration of Human Rights (*).

Enquiry question 4: What are the outcomes of geopolitical interventions in terms of human development and human rights?

Key idea	Detailed content	
8A.10 There are several ways of measuring the success of geopolitical	 Measurements of success comprise a wide range of variables, including improvements in health, life expectancy, educational levels, gender equality, freedom of speech and successful management of refugees as well as increases in GDP per capita. (8) 	
interventions.	 For some governments and IGOs, the introduction of democratic institutions is deemed important and freedom of expression is seen as central to the development of democratic and capitalist societies. 	
	c. For other countries, (*) success is measured in terms of economic growth with less attention to holistic development (human wellbeing) or human rights and the development of democratic institutions.	
8A.11 Development aid has a mixed record of success.	a. The relationship of aid, development, health and human rights is unclear, with relative success stories in some states (*) Botswana or Ebola in West Africa) contrasted with relative failure in other states (*) Haiti, Iraq).	
	 In some states that receive substantial development aid, economic inequalities have increased while in other states economic inequalities have decreased; this in turn impacts on human development including health and life expectancy. (9) 	
	c. The extent to which superpowers use development aid as an extension of their foreign policies and judge success in terms of access to resources, political support in IGOs and formation of military alliances. (10)	
8A.12 Military interventions, both direct and indirect, have	a. The recent history of military interventions, both direct and indirect, suggest that there are significant costs, including loss of sovereignty and human rights (*) and contrasts between short-term gains with long-term costs (*).	
a mixed record of success.	 Other non-military interventions may have a stronger record of improving both human rights and development (*) Cote d'Ivoire 2011). 	
	c. Lack of action also has global consequences (*) which may impact negatively on progress in environmental, political and social development (human wellbeing and human rights).	